## Smoke Watch 17.3.2010

Fri Mar 19, 2010 11:04 pm Smoke has been increasing since the burn season started on the 12/3/2010 Today it was really bad across the northern parts of Tasmania as you can see from the pics and the air monitoring readings provided by the EPA Division.



Exeter covered in smoke. Match it up with the air quality readings below P1000789small.jpg (31.87 KiB)



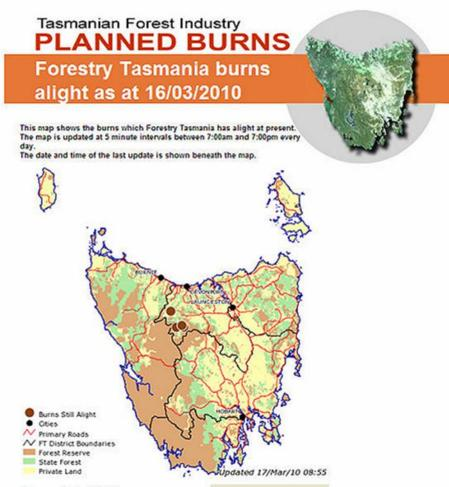
Launceston had disappeared in the smoke. This city of over 100,000 people was nowhere to be seen. P1000805small.jpg (30.56 KiB)

	ER.CO	MA WEATHER	Онсия		d	5	Weat Click	
iome > Tasmania > Launo	Detailed	ton V	Veather					
WA SA NEW	Extended Fo	recast	Detailed Forecast	Current Conditions	Rad	iar		
SA NSU ACT.	Wednesd	ay		Wind	Rain	HumidT	emp	
TRS 💙	Morning	6 M	ostly Sunny. Cool.	12 km/h NW		59%	23	
Queensland New South Wales/ACT	Afternoon	<u>(</u> ти	ostly Sunny. Mild.	13 km/h W		61%	25	
Victoria Tasmania	Evening		ight Rain. Mostly Suni ool.	ny. 9 km/h WSW	1mm (30%)	79%	18	
South Australia Western Australia	Overnight	С н	aze. Cold.	4 km/h SE	-	86%	15	
Northern Territory Browse	Thursday			Wind	Rain	HumidT	emp	
	Morning	🔶 s	unny. Cool.	6 km/h NE	-	78%	17	
	Afternoon	<b>е</b> н	igh Level Clouds. Co	ol. 12 km/h NNW	-	62%	21	
	Evening		ight Rain. Mostly Clou old.	idy. 10 km/h NW	1mm (33%)	79%	14	
World Weather	Overnight	J.L	ight Rain. Broken Clo ool.		3mm (42%)		17	

Launceston's weather @ 08:53:26 weather17.3.10a.jpg (95.79 KiB)


CUR				
		Conservation and	РМ <sub>10</sub> µ9	PM 2.5 g m <sup>-3</sup>
erby 1	7/03/2010	11:30	117	94
dale 1	7/03/2010	11:30	111	99
dale 1	7/03/2010	11:30	105	94
lens 1	7/03/2010	11:30	115	95
ngal 1	7/03/2010	11:30	31	19
ston 1	7/03/2010	11:30	30	11
ille 1	7/03/2010	11:30	12	3
bury 1	7/03/2010	11:30	13	4
eter 1	7/03/2010	11:30	151	123
styn 1	7/03/2010	11:30	21	6
etna 1	7/03/2010	11:30	16	7
tone 1	7/03/2010	11:30	51	36
iver 1	7/03/2010	11:30	32	15
ield 1	7/03/2010	11:30	29	17
	ion DI erby 1 dale 1 da	(Most re ion Date DD/MM/YYYY erby 17/03/2010 dale 17/03/2010 dale 17/03/2010 dale 17/03/2010 ston 17/03/2010 bury 17/03/2010 eter 17/03/2010 styn 17/03/2010 dane 17/03/2010	(Most recent of ion Date Time DD/MM/YYYY AEST erby 17/03/2010 11:30 dale 17/03/2010 11:30 dale 17/03/2010 11:30 dale 17/03/2010 11:30 ston 17/03/2010 11:30 dury 17/03/2010 11:30 eter 17/03/2010 11:30 styn 17/03/2010 11:30	Image: Most recent data           ion         Date Time DD/MM/YYY AEST         PM10 property           Derby         17/03/2010         11:30         117           dale         17/03/2010         11:30         111           dale         17/03/2010         11:30         111           dale         17/03/2010         11:30         111           dale         17/03/2010         11:30         105           ingal         17/03/2010         11:30         31           iston         17/03/2010         11:30         31           iston         17/03/2010         11:30         12           ibury         17/03/2010         11:30         13           ieter         17/03/2010         11:30         21           ieter         17/03/2010         11:30         21           ieter         17/03/2010         11:30         21           ieter         17/03/2010         11:30         51           ieter         17/03/2010         11:30         51           ieter         17/03/2010         11:30         32

Real-time indicative air quality readings current\_BL\_rt\_data\_jpeg17.3.10...12.40.jpg (81.78 KiB)

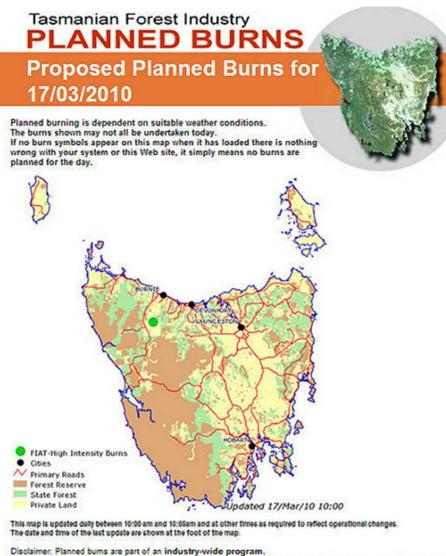


Company Contact Details

At 08.55 hrs this day there were 4 burns still burning from the day before, ie, on the 16/3/10 currentFT burns17.3.10small.jpg (256.1 KiB)



These burns were still burning at 12.32pm currentFT burns 17.3.10....12.32small.jpg (263.86 KiB)



These are the approximate locations of burns planned by <u>Forestry Tasmania</u> (FT) and members of the <u>Forest Indust</u>

At 10am there was another burn proposed whilst the previous 4 were still alight, but in actual fact there were 5 burns lit according to Forestry Tasmania in the Examiner newspaper the next day

plannedburns 17.3.10..12.27small.jpg (325.28 KiB)

```
ABC·NEWS¶
Updated·Thu·Mar·18,·2010·10:38am·AEDT¶
¶
The company [Forestry Tas]-says it did not conduct any ¶
fuel reduction, or regeneration burns in the region yesterday.¶
```

```
Forestry claim they did not burn today ABC18.3.10.jpg (13.49 KiB)
```

```
The Mercury newspaper.¶
MICHELLE PAINE¶
Thursday March 18, 2010-06:26am¶
```

Forestry Tasmania said it had no burns yesterday and the five burns on Tuesday "contributed little if anything to smoke in the North-East". *It was quoted in the Mercury newspaper there were no Forestry Tas. burns today.* Mercury18.3.10.jpg (10.77 KiB)

## Examiner newspaper 18.3.2010

Although Forestry Tasmania has started its controversial autumn burn off season, it said that five planned burns yesterday in the Mersey district did not produce a large amount of smoke.

Forestry Tas admits to five burns in the N/W of the state five burns17.3.10 small.jpg (25.15 KiB)

by GarryStannus on Mon Mar 22, 2010 5:34 pm

Hi Oximeter,

If you have another look at the burns that were happening on that Wednesday, and enlarge the map a bit you'll see actually there are four (one symbol is super-imposed almost on top of another) This, plus the 'proposed burn', would then make up the number of five. Keep up the good work,Garry

Re: Smoke Watch 17.3.2010